



Lise Coquilleau

Kentucky Department of Fish and Wildlife Resources

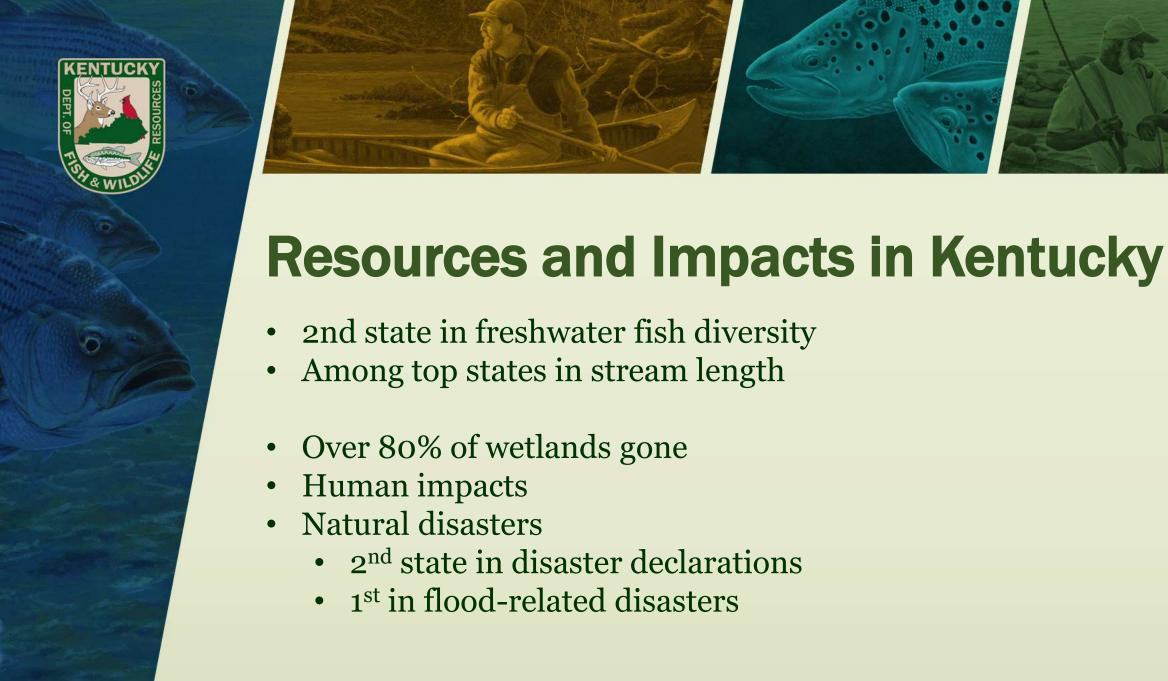
Kentucky Wetland and Stream Mitigation Program

Frankfort, KY

Session D
National Stream Restoration Conference
August 2023

••• Serving People, Conserving Fish and Wildlife •••





Summer 2022 Severe Storms, Flooding, Landslides, and Mudslides



The conterminous United States are projected to become more prone to flash floods in a high-end emissions scenario

Zhi Li, Shang Gao, Mengye Chen, Jonathan J. Gourley, Changhai Liu, Andreas F. Prein & Yang Hong

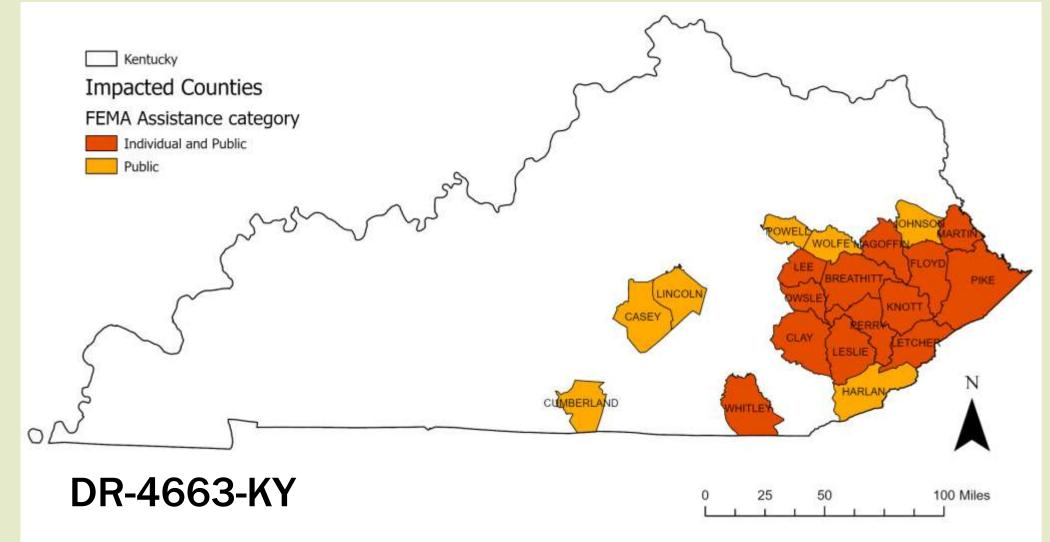
<u>Communications Earth & Environment</u> **3**, Article number: 86 (2022) <u>Cite this article</u>

Breathitt Co., picture credit: KY Transportation Cabinet

- July 26th to 30th 2022
- Peak total rainfall 14-16"
- North Fork of the Kentucky River at Jackson set new record crest of 43.47 ft
- 80% of inundated homes were outside of "high-risk areas"



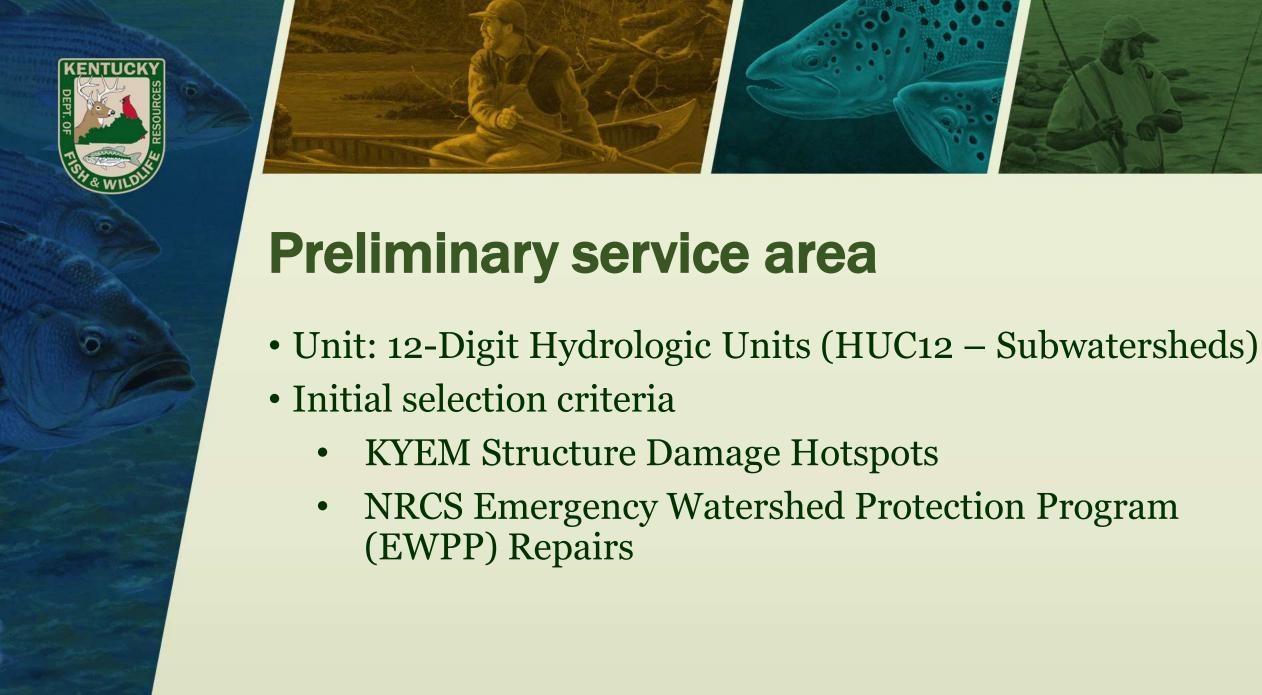
Summer 2022 Severe Storms, Flooding, Landslides, and Mudslides

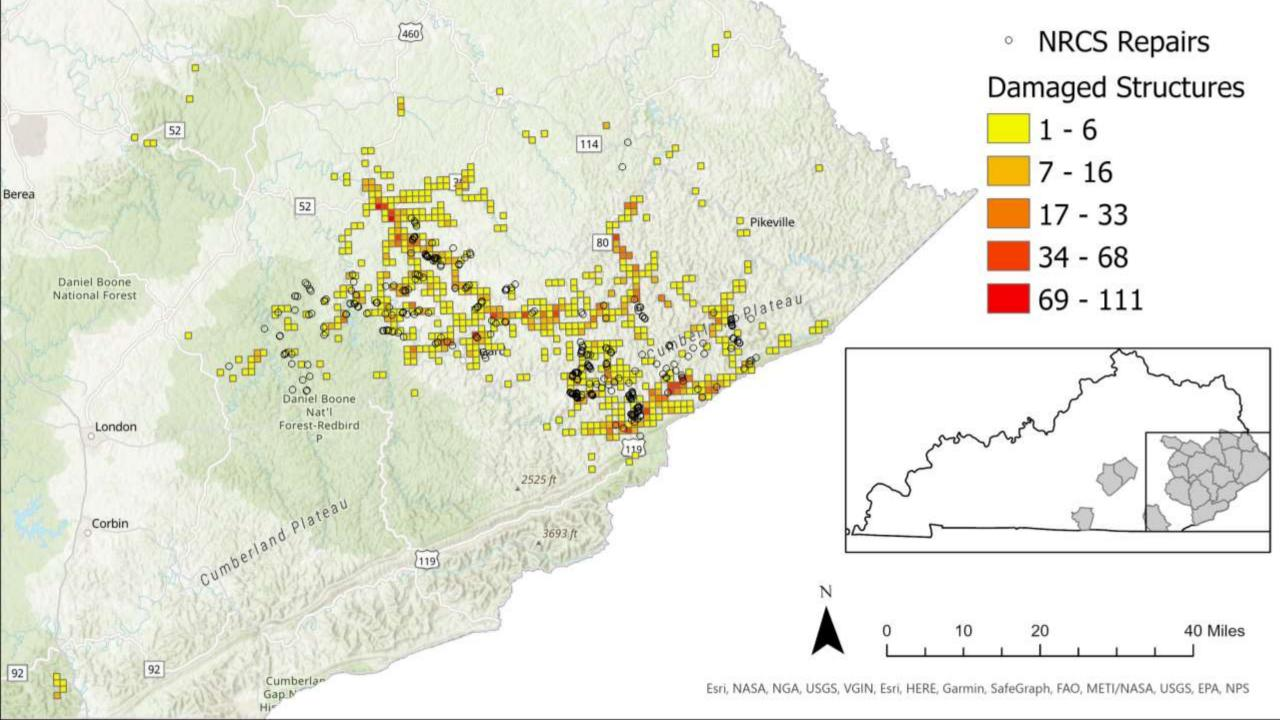




Combining flood mitigation with stream and wetland restoration

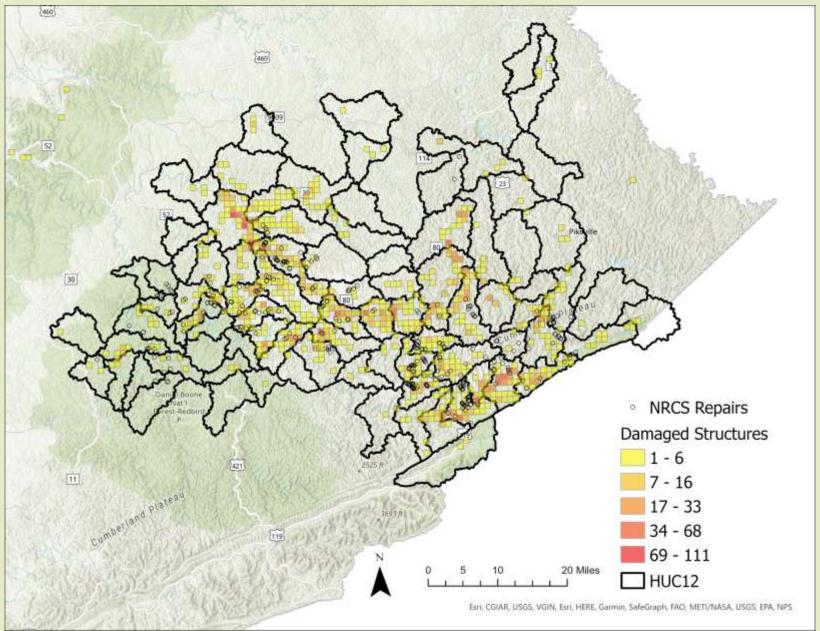
- USACE asked us to focus some of our search for new projects in the impacted zone
 - Target most affected areas
 - Compound positive effects of different agencies' mitigation efforts (buyouts, repairs...)
- Different funding source: FILO reserve
- Higher risk tolerance
- Broader scope of activities







Preliminary selection of HUC12s

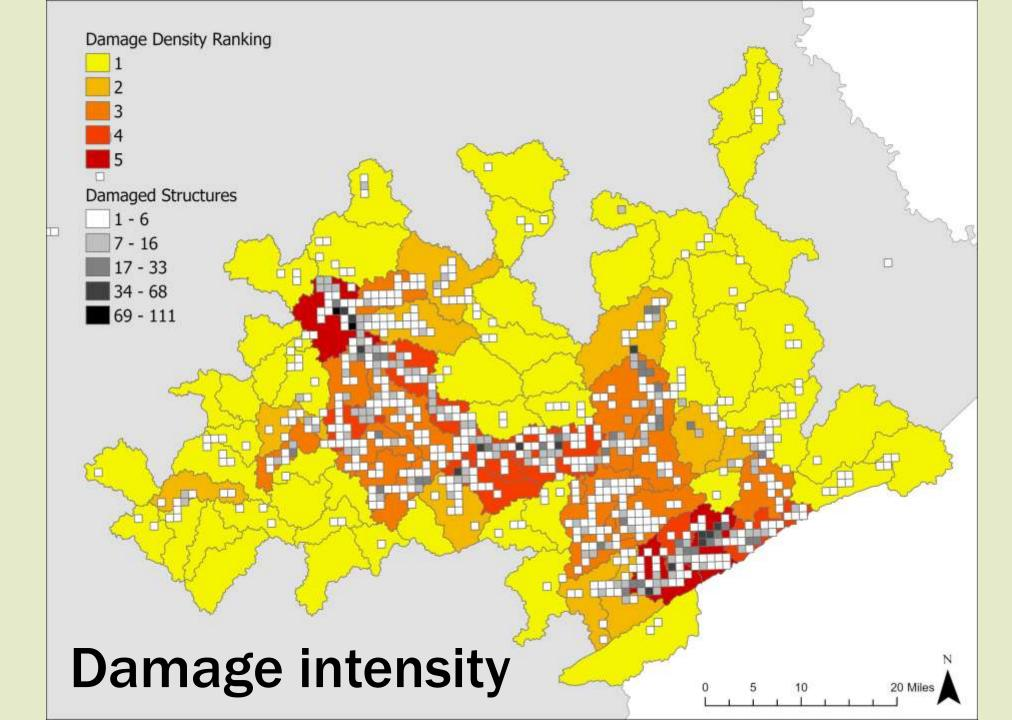




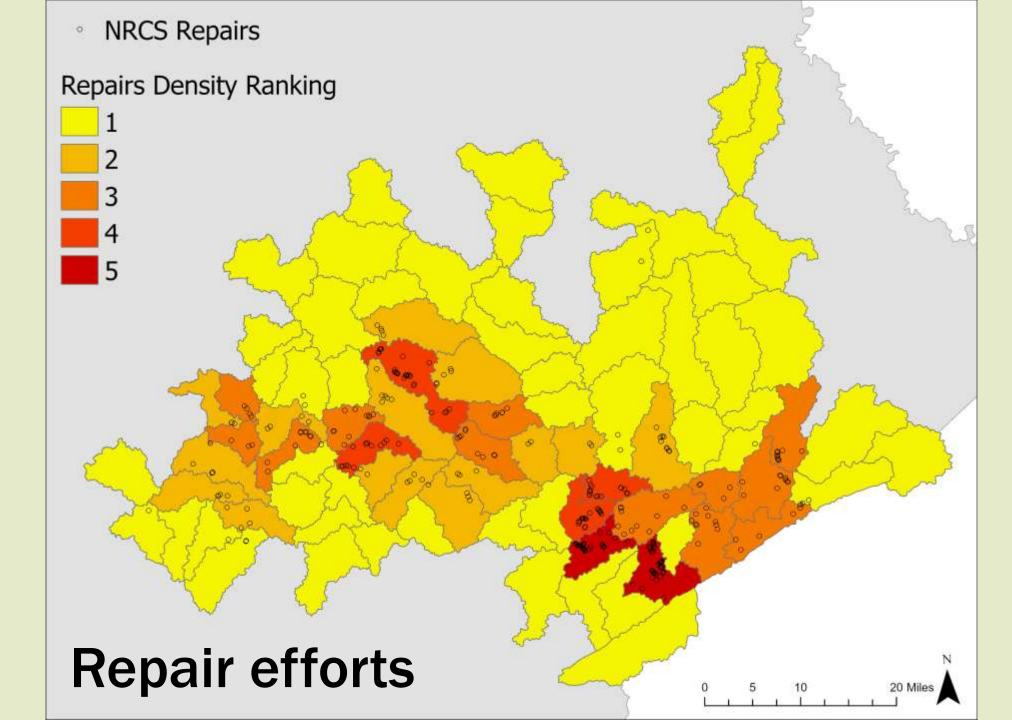
HUC12 Priority Ranking

- Select prioritization criteria
- Quantify criteria within each HUC12
 - Normalize parameters by HUC area
 - Sort into classes, ranked 1-5 (Jenks Natural Breaks)
 - Sum criteria ranks by HUC to obtain priority "score"

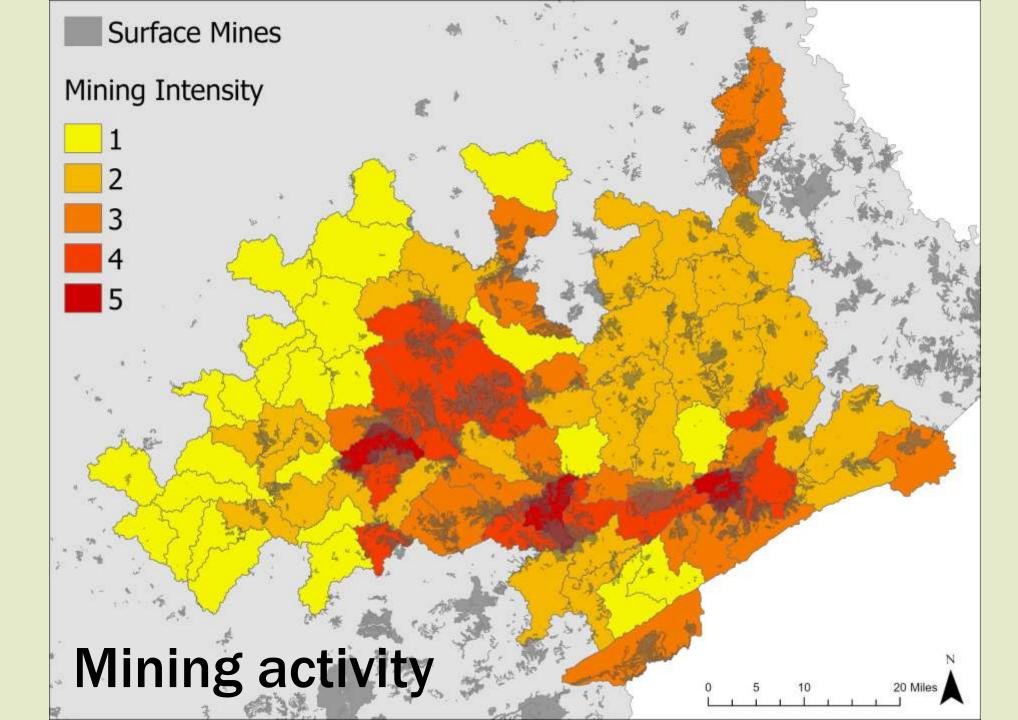




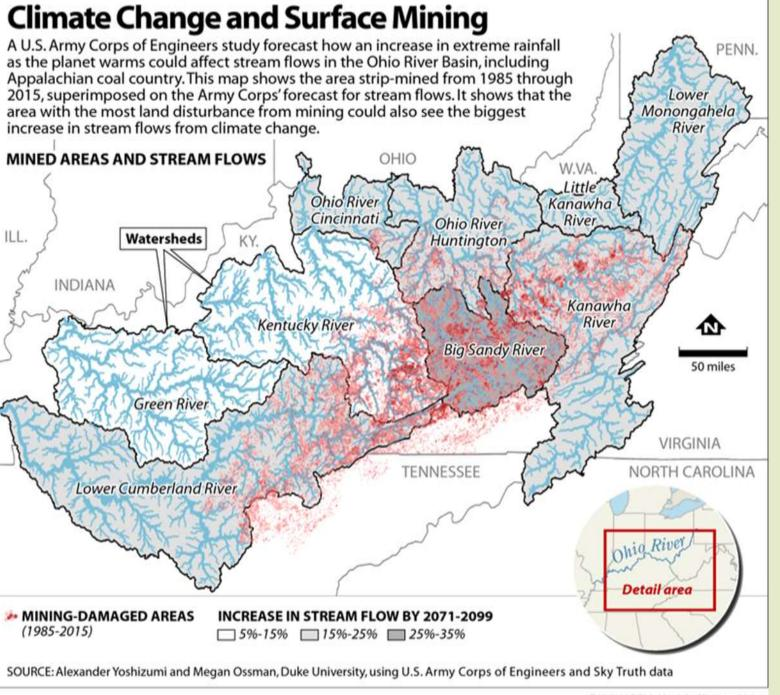




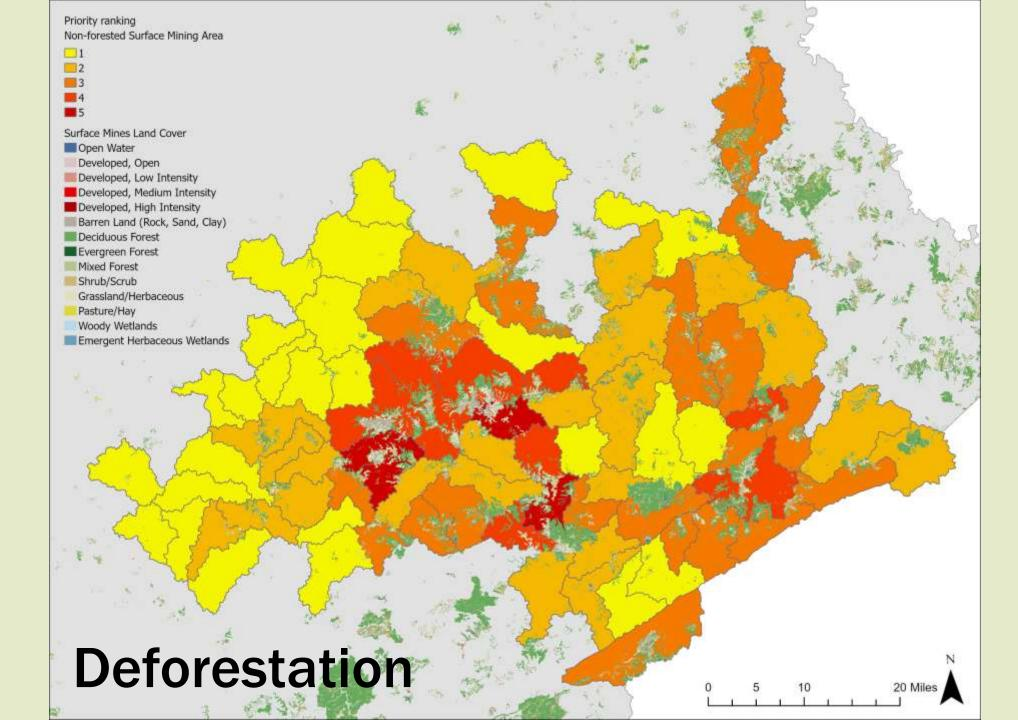




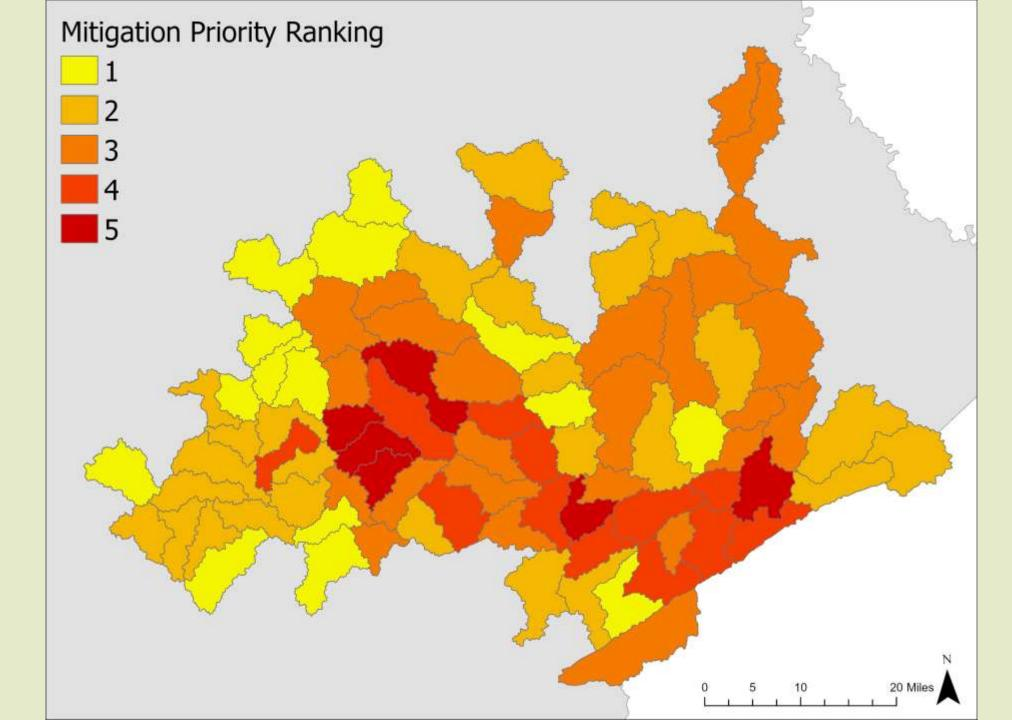




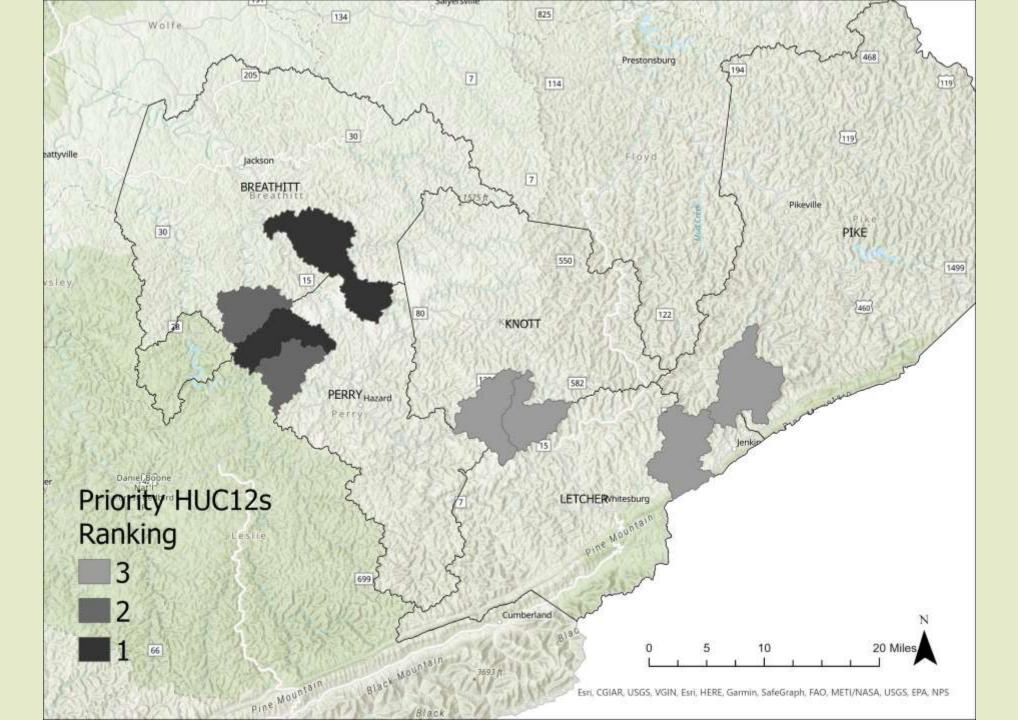














Next Steps

- Continue refining priority areas?
- Other potential criteria:
 - Floodplain permits
 - Presence of small drainage areas
 - Buyout data if available
- Look up plat maps and contact landowners
- Formally establish full scope



Challenges

- Access to data
- Meaningful site selection
- Determining success of future projects
- Balancing efforts with rest of ILF program needs



Thank you

lise.coquilleau@ky.gov