Northern Virginia Stream Restoration Bank (NVSRB) – Wetland Success??

Case Study of an Urban Stream Priority 1 Restoration Project Restoring Riparian Wetlands

Frank R. Graziano, P.E.

Vice President, Wetland Studies and Solutions, Inc. fgraziano@wetlands.com

August 22, 2023

Wetlan tudies and Solutions a DAVEY 😤 company

Wetland Studies and Solutions, Inc.a DAVEY & company

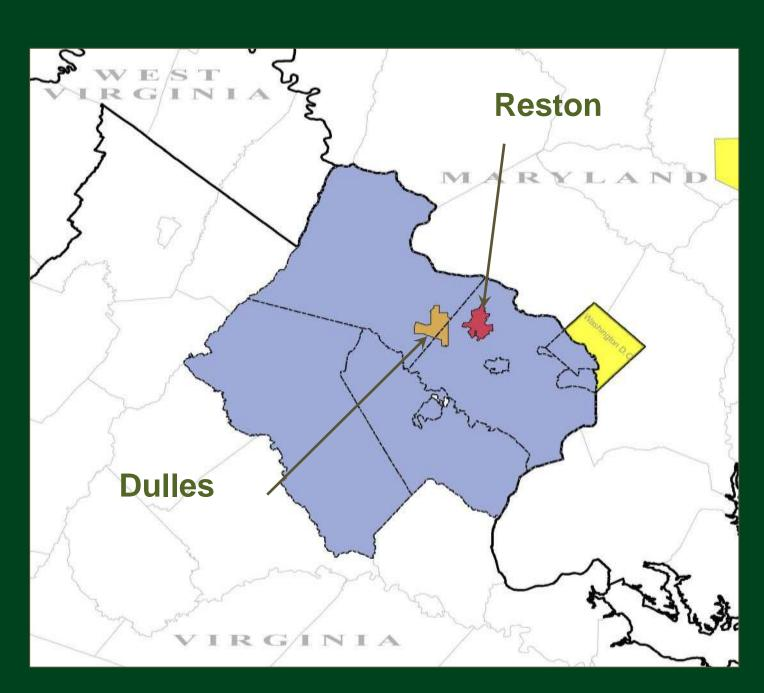
Natural & Cultural Resources Consulting Firm:

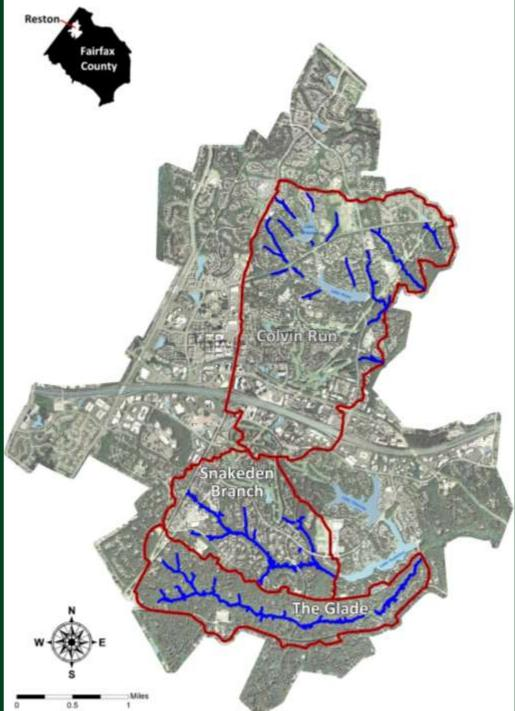
- Founded in 1991
- 300+ Staff

Acquisition by The Davey Tree Expert Company (2014):

- Founded in 1880
- Largest employee-owned service company in U.S.





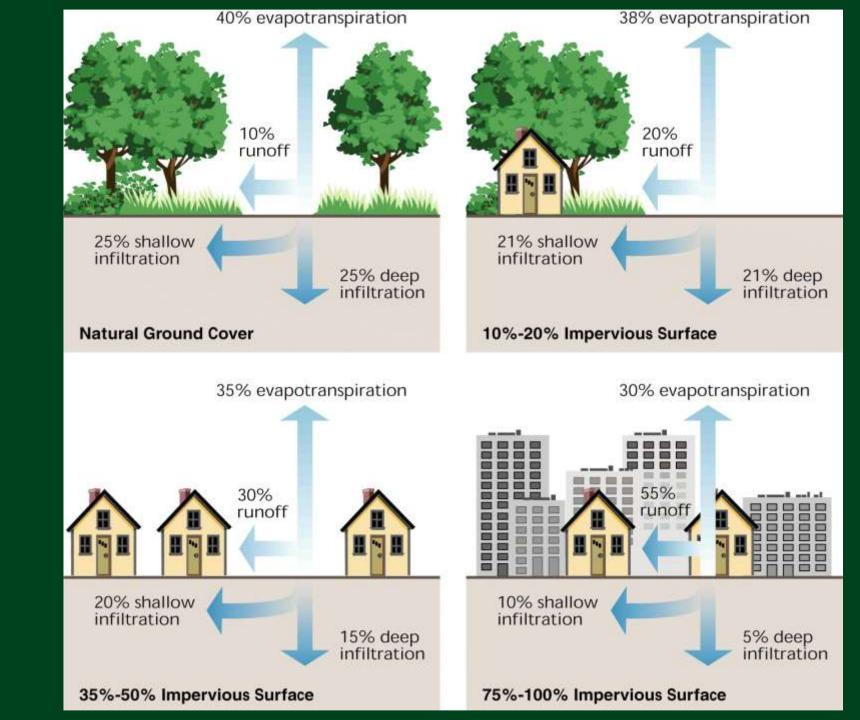


Snakeden Branch Watershed

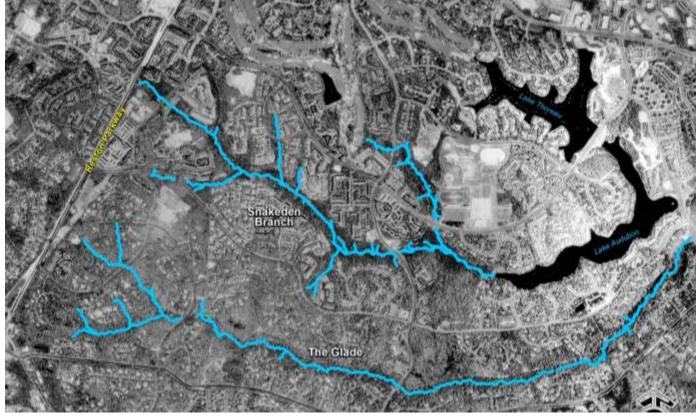
1

The Glade Watershed Lake Thoreau


The urban watershed problem













NVSRB Approval Process Wetland Studies – Reston Association





lies and Solutions, Inc.

NVSRB Construction

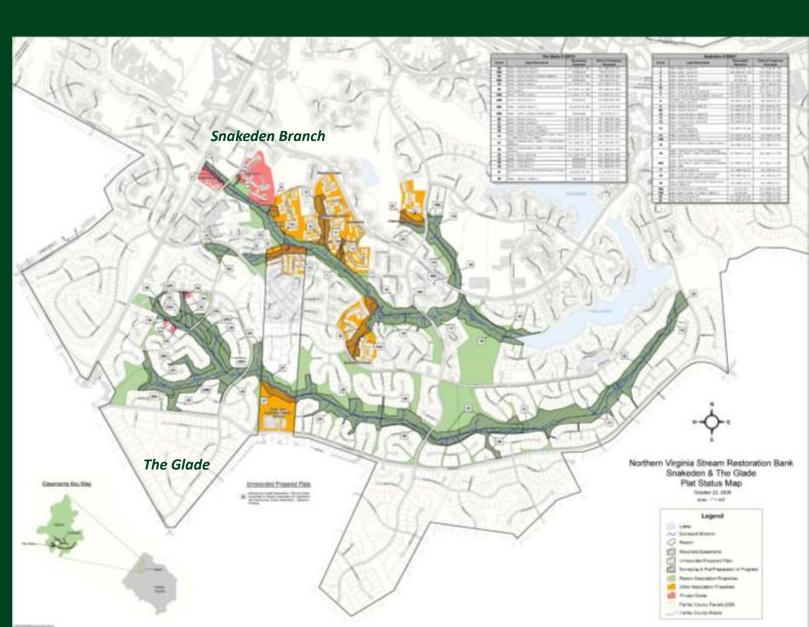
Wetland Studies – Reston Association





Data Collection

- Aerial and Field Run Survey
- Cultural Resource Review
- Wetland Delineations
- Tree Surveys
- Geomorphic Assessments
- Easement Preparation




Tree Survey : ± 35,000 (4" DBH)

Common Name	Genus & species	%
Yellow Poplar	Liriodendron tulipifera	40
Red Maple	Acer rubrum	25
White Oak	Quercus alba	7
Black Gum	Nyssa sylvatica	7
American Holly	llex opaca	3
Black Cherry	Prunus serotina	2
Northern Red Oak	Quercus rubra	2
Mountain Chestnut Oak	Quercus montana	2
Black Oak	Quercus velutina	2
Remainder		<1



Tropical Storm Hanna (9/06/08) 100-yr event (6.22" in 9 hours)





Tropical Storm Hanna 2 days later





Non-Meteorological Storm

RESTON Asso. WILL CUT DOWN OUR WOODS IN DECEMBER (Walk on Soapstone by 711 & Terrasct)



Public Relations Blitz


- Stream Walks
 - Pre-Design, Concept, Final
- Individual Walks, Kitchen Table Plan Reviews
- Presentations to HOA's
- All Project Materials on Project Website
- Plant Saves

Critical for Meeting Success – Food!











9 Months





2.5 Years














Years







6 Months





2.5 Years

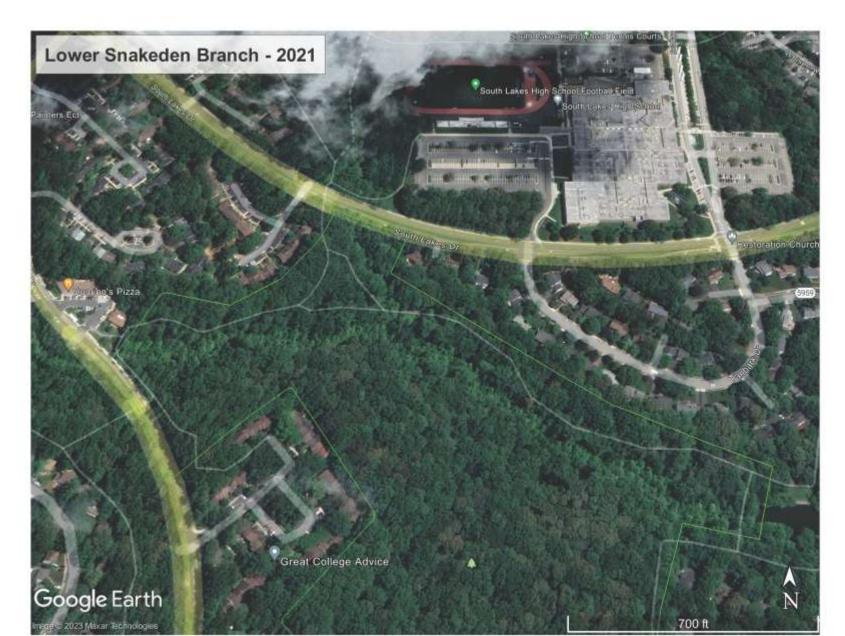


Canopy Coverage





Canopy Coverage





Widespread Support

- Chesapeake Bay Foundation
- Northern Virginia Soil and Water Conservation District
- Trout Unlimited (NoVA Chapter)
- Potomac Conservancy
- Friends of Reston for Community Projects
- The Nature Conservancy
- VA Department of Forestry



Annual Kids Trout Fishing Day











Overbank Wetland Creation??

The Glade – 0.48 ac Impact

- Mitigation required
- Confident overbank wetlands would be created
- Wetlands created, refund received, funds used for re-delineation of entire watersheds

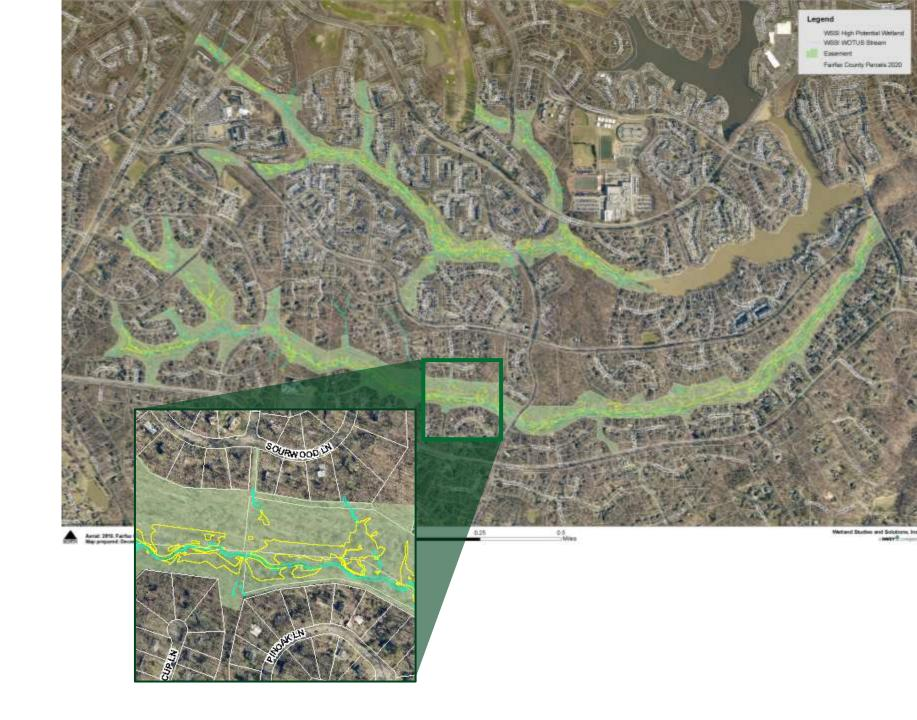


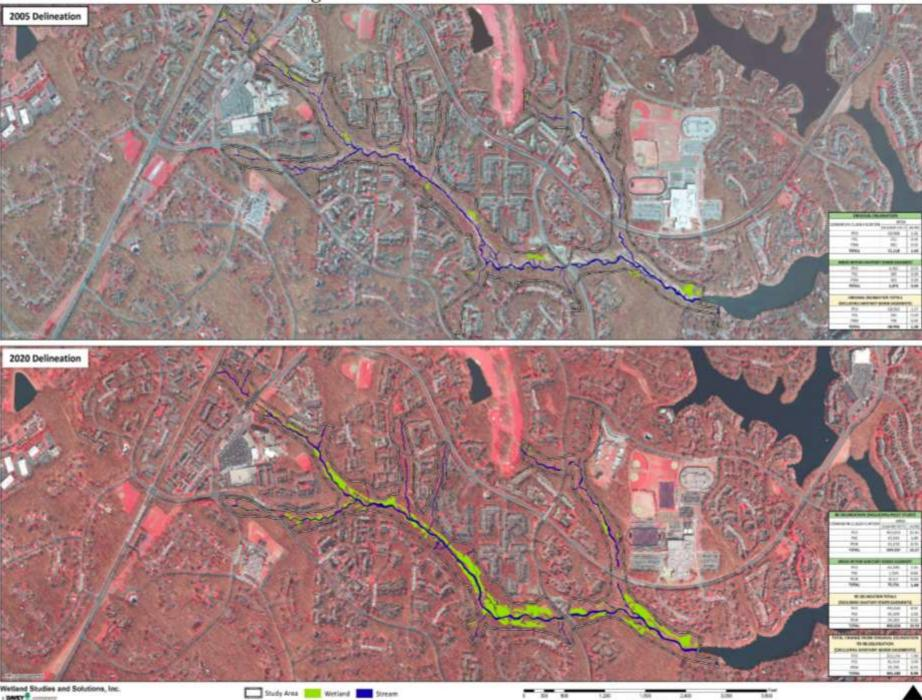


Overbank Wetland Creation??

±25 acres



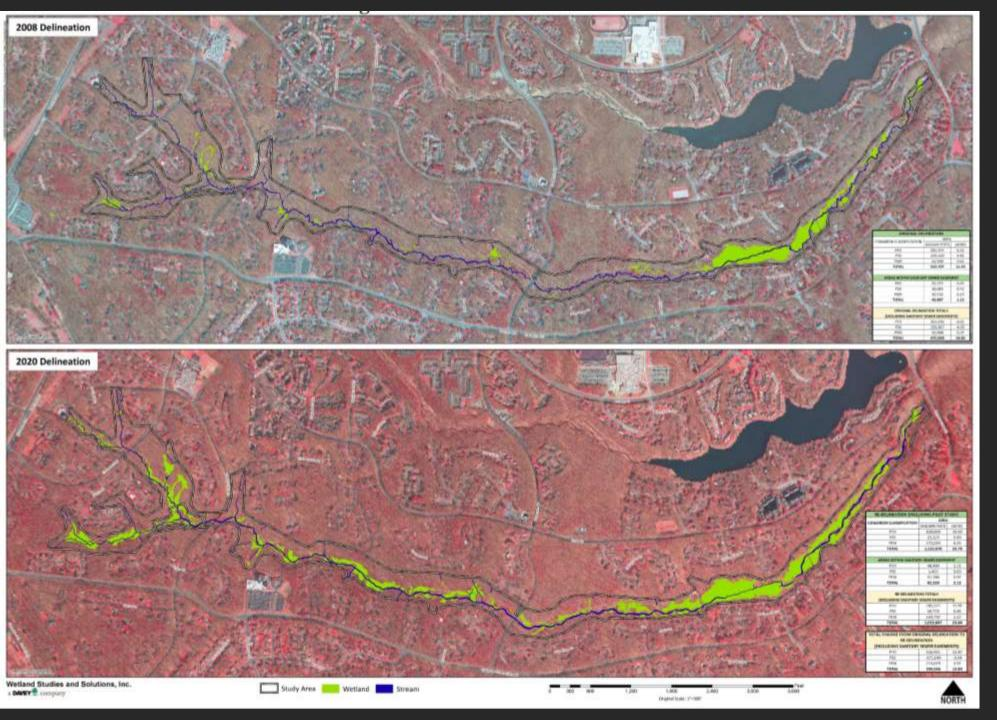




Snakeden **Branch**

Additional 10.64 ac





The Glade

Additional 13.83 ac



RPG's Stream Research Initiative

Assessing physical improvements to a restored urban stream to improve function/condition with methods such as:

- Fresh water mussel introduction (2,000 placed 7/27)
- Habi Tubes
- Leaf pack/organic filter dams
- Bioengineered outfalls
- X-section modifications to increase OB flow
- Invasive species
- Monitoring urban hydrology



www.resourceprotectiongroup.org



RPG's Stream Research Initiative

Link to USGS project page:

https://www.usgs.gov/projects /restonstreams Science to Support Stream Restoration Research in Reston, Virginia

April 2022

Brendan Foster

bfoster@usgs.gov

858-245-3276



This information is preliminary and is subject to revision. It is being provided to meet information is provided on the condition that neither the U.S. Geological Survey n liable for any damages resulting from the authorized or There's no one better in the field!

